

Operational Oceanographic System

NOOS annual meeting 2021 3 & 9 Dec 2021, virtual



House keeping

- All : Do you agree sessions are recorded?
 - Video won't be publicly published on internet
 - a temporary link will be shared with members that could not attend the meeting and would like to view our discussions.
- Speakers: Could you please send me a copy of your ppt ?
 - They will be uploaded on annual meeting webpage



Agenda Session #1 (today)

NOOS and NOOS ambassadors update

- 9h30 : Welcome and NOOS chair report
- 9h50 : Update MME
- 10h05 : progress BMA on waterlevel, waves and swell
- 10h20 : Report about the NOOS Offshore Windfarm initiative
- 10h35 : Ferry Box task teams : Recent activities with NOOS
- 10h50 : Short update from the other NOOS working groups and ambassadors

NOOS members update

- 11h05 : UK updates
- 11h15 : Current and future plans for operational observations at NL wind farms
- 11h30 : News from MARNET
- 11h45 : Discussions
- 12h00 : Closure of the session



Agenda Session #2 (Thursday 9th Dec)

EuroGOOS office update

• 9h35 : Update from EuroGOOS

NOOS members update

- 9h50 : New webservices and data services at Rijkswaterstaat
- 10h05 : Latest progress in Ocean Forecasting at the Met Office
- 10h20: Recent advances in marine pollution modelling : results from the IMAROS and MANIFESTS projects
- 10h35 : Discussion Developments in the atmospheric weather prediction models

NOOS business meeting

- Work plan for 2022
- New logo
- Ad-hoc drafting committee to update MoU
- Election one SG member (no nomination received yet)
- Next annual meeting

Missing : Update from pan EU initiatives


(CMEMS, Copernicus Coastal Service, JERICO, EMODNET, EOOS, CoastPredict, Green Deal...)



NOOS Visual Identity



North West European Shelf Operational Oceanographic System









NOOS Chair report



NOOS: a ROOS, a network of Institutes & a network of people !

NOOS is a network of 23 governmental agencies and research institutions

- •From the 9 countries bordering the NWS
- Active in operational oceanography
- •Willing to operate real-time operational data, products and services
- •For the whole NWS and its Atlantic margin



Multi Model Ensemble of Multi Year Products

MME MYP SST in Feb-2002

Overview Multi Year Produc



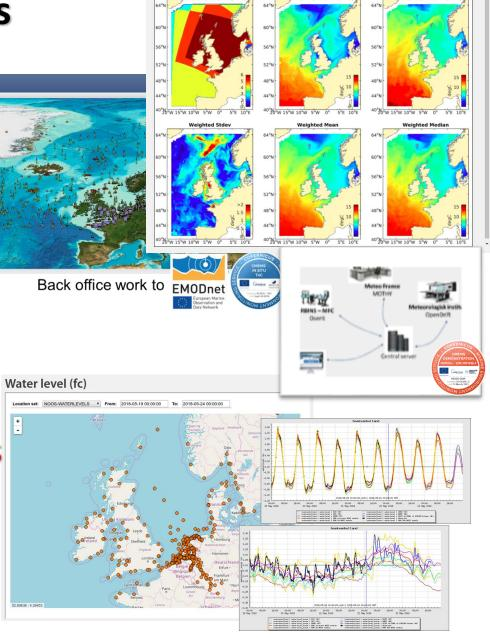
NORTH WEST SHEL

Sharing inspiring ideas & innovation

Co-producing community services

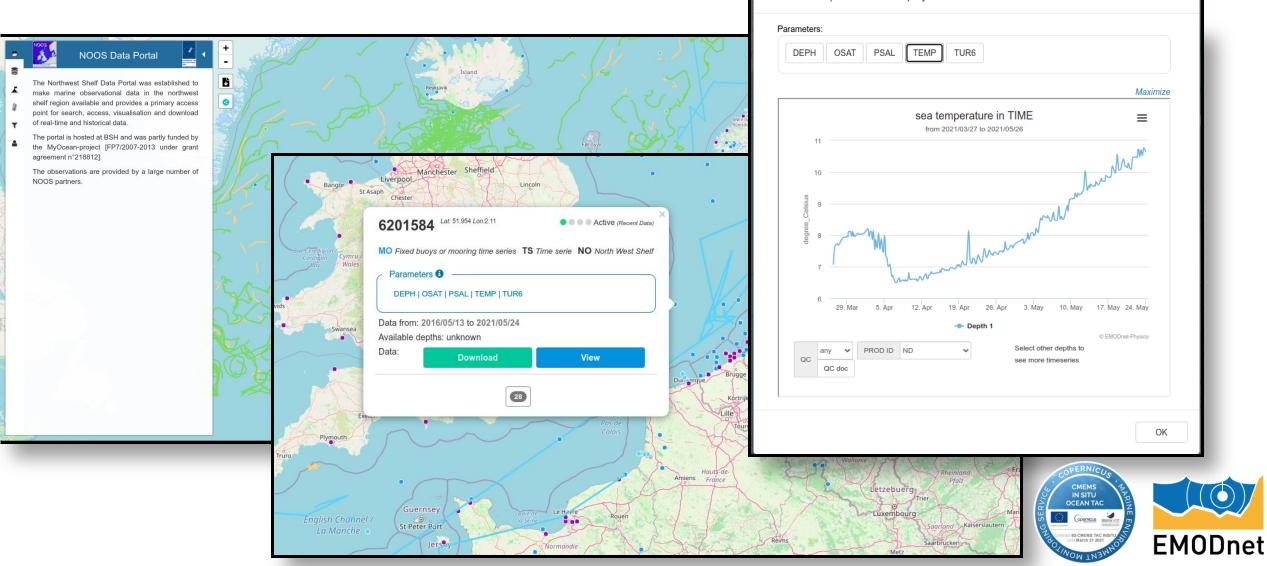
- Data portal,
- Storm surge & waves BMA forecast
- Multi-models ensemble forecast & reanalysis
- NOOS-Drift, a multi-models ensemble system to assess and improve drift forecast accuracy

Contributing to pan European structuring initiatives [CMEMS, Copernicus Coastal Service, JERICO, EMODNET, EOOS, CoastPredict, Green Deal...]





Release of a new NOOS data portal, based on CMEMS INS-TAC dashboard: https://noosportal.bsh.de/



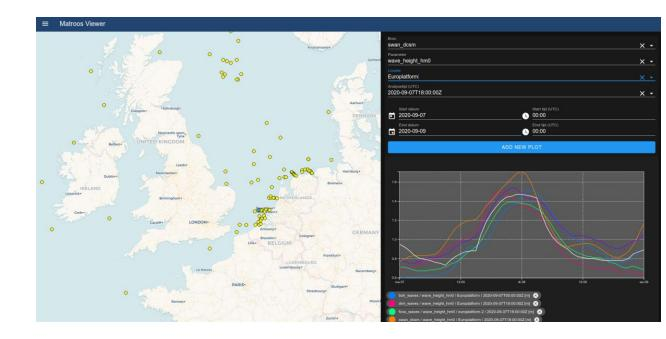
KoM of the "new" working group on waves and sea level observations and forecast

7 tasks:

- Data exchange
- Reference vertical level
- new BMA system
- Evaluation and quality control
- Vizualisation



- Relation with EU data projects and similar EU initiatives

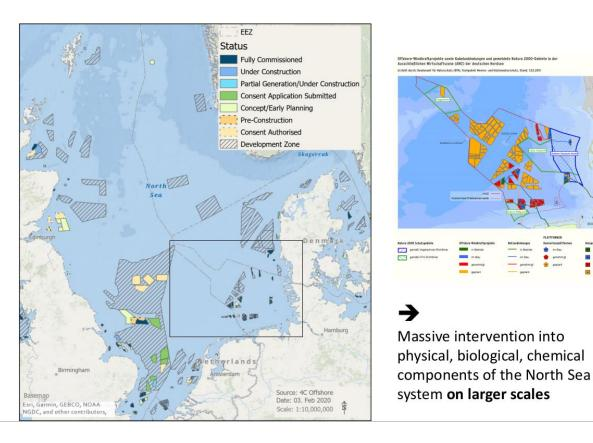


KoM of the Offshore Renewale Energy Exchange Group

Mshore-Windkraftprojekte sowie Kabelanbindungen und gemelde Jusschließlichen Wirtschaftszone (AWZ) der deutschen Nordsee saert für Naturschutz (870). Fachgebiet Reeres- und Kö


→

Offshore Renewable energy (ORE) in the North Sea



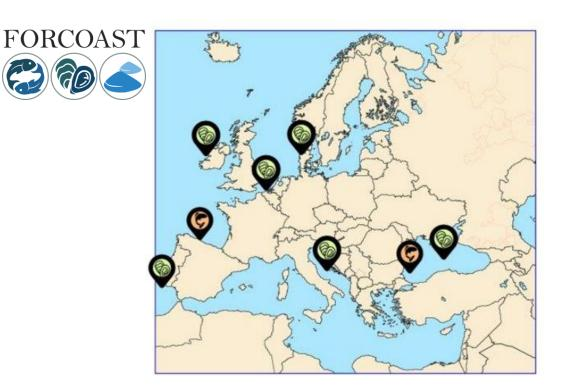


EU Projects









SMECS

Seamless European Marine Climate Service for low-carbon & climate resilient future

Activities as NOOS chair	More than 30 days!!!
NOOS steering committee	11/06/2021 + 22/11/2021 + many emails Turning into a monthly meeting in 2022 To elaborate strategy 2030
 NOOS WG meetings: Kick of Sealevel and waves meeting NOOS Offshore Renewable Energy meeting QC meeting for sealevel & waves obs and forecast 	11/06/21 + 13/07/21
Revamping ROOSes Website + ROOSes visual identity	10/11/2020 + 9/02/2021 + many emails + NOOS consultation
 Representing NOOS : EMSA correspondence expert group on drift modelling JERICO weeks CMEMS General Assembly Blue Cloud Webinar GOOS webinars : ocean-ops dashboard / kick off UN decade initiative in ocean forecasting 2nd anniversary EuroSEA 	26-28/01/2021 + 23/03/2021 + 14/4/21 + 19-25/4/21 + 8/7/21 + 16/09/21 + 16-19/11/21 + 25/11/21
EOOS operation committee	24-25/11/20 + 10/03/21 + 15/09/21
EuroGOOS ROOSes chairs meeting	15 & 21 Dec 2020
EuroGOOS conference meeting (prepa meeting + review + rapporteur)	11/01/2021 + 12/03/2021+3-5/5/21
EuroGOOS integration meeting	1/09/21 + 29-30/11/21
EuroGOOS General Assembly	27-28/5/2021 + 2/9/21
 EuroGOOS Working groups Science Advisory Working Group Coastal working group 	5/10/21 + 8/11/21 + monthly meetings

NOOS

NOOS in a ever evolving landscape; From a bottom-up dynamic to a top-down dynamic?



More sciences and more projects

- <u>Mission Europe</u> "Restore Ocean and Water"
 - Lighthouse call for North Sea and Baltic Sea "Low Carbon Blue Economy", with a focus on aquaculture
- DTO model code integration
- Interreg project
 - Interreg North Sea Region (BE, DK, FR, D, NO, SW, NL) "Greener more sustainable future"
 - <u>Call 1 is on-going : 7 March 2022 (EoI) and 22 April 2022</u> > Priority 3 Sustainable North Sea
 - Interreg North West Europe Region ?
 - Interreg Europe
- CMEMS tenders (ocean state report, ocean indicators, etc.)



Making NOOS more understandable and increasing its visibility

- Updating NOOS MoU and NOOS strategy
- Developing an integrated catalogue of our members products and services?
 - Based on ERDDAP?
- Developing a database of NOOS members projects and initiatives?

To tackle these challenge, the Steering Committee has decided to meet on a monthly basis from 2022 onwards

